

GIS

- - GISGIS
 - GISGIS
- GIS

YellowfinGISGISGIS

GISGIS

GISYellowfinVARCHARGISGISVARCHAR

VARCHAR

1. Geo PolygonCLOB

2.

Definition Data Conversion Format Access Hierarchy Image Save

Name / Table: GEOPOLYGON / AgencyCountryGeometry

Business Name: GeoPolygon

Description: GeoPolygon

Category: Address Location Edit Categories

Data Type: Clob

Field Type: Dimension

Source: Oracle

3. WKT

Definition Data Conversion Format Access Hierarchy Image Save

Database Type: Clob

Converters: None Found

Add a Converter:

Converter: Select... Select... WKT to Geometry Converter Text To Geometry Converter WKT Geometry Converter

4. /

5.



Definition Data Conversion Format Access Hierarchy Image Save

Database Type: Clob

Converters: None Found

Add a Converter:

Converter: WKT Geometry Converter

Text Format: Longitude/Latitude

Cache Field: Name

Add Cancel

6. WKT

Definition Data Conversion Format Access Hierarchy Image Save

Database Type: Clob

Converters: WKT Geometry Converter

Converted Data Type: GIS Geometry

Add a Converter:

Converter: Select...

7. GIS

8.

Save

Save

Selections | Data Conversion | Format | Access | Security | Design

Name / Table: GEOPOLYGON / AgencyCountryGeometry

Business Name: GeoPolygon

Description: GeoPolygon

Category: Address Location [Edit Categories](#)

Data Type: Circle

Converted Data Type: GIS Geometry

Field Type:

- Dimension
- Metric

GISGIS

MySQLOraclePostgreSQLMS SQL Server 2008GIS

1. GIS

GIS

Selections | Format | Access | Security | Design

Name / Table: value / Geometry

Business Name: value

Description: value

Category: Report [Edit Categories](#)

Data Type: GIS Multi Polygon

Field Type:

- Dimension
- Metric
- Other

2. //

3.

Save

Selections | Format | Access | Security | Design

Field Type: Dimension

Converted Data Type: GIS Multi Polygon

Format: Longitude/latitude

Circle Field: Longitude/latitude

Format: Default Geometry

GIS

1.


Dashboard | **Create** | Browse | Administration | Logout


+ | Create

- Report
- Dashboard Tab
- Storyboard
- View

2.

Create report using:

Drag and Drop Builder 

Drag and Drop Builder 

CSV Import

Freehand SQL


Advanced Options

Jasper Reports

3. Ski Team



4.

Create report using: Drag and Drop Builder 

Available Views:

Search your views

Filter by:

Filter Data Source

Filter View Category

Filter View Type

| Name | # Reports | Recent Size | Source | Default |
|----------------------|---|-------------|--------|---------|
| Ski Team | This is a virtual view for training and other purposes. | | | |
| Ski Team Cached | | | | |
| New View | | | | |
| EventChartSample | 74 | Samples | | |
| Freehand View | 126 | Ski Team | | |
| Translations - 28 My | 284 | Sample Data | | |

5. CountryGeo Polygon

6. ()Invoice Estimate3

7.



8.

Data Fields

Columns

Report Options

Display Data As

Data Output

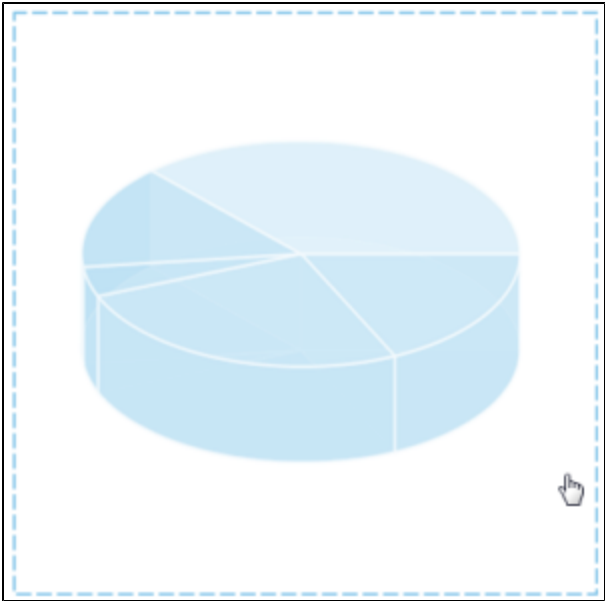
Analysis

Report Type

Filters

Report Sections

9. GIS



10. GIS

Save

Chart

Settings

APC

Position

Font

Style

Gridlines

Chart Type: Map

GIS Map

GIS Map: A thematic map which is drawn based on GIS coordinates.

Save

Cancel

11. GIS

12.

GIS Athlete Geo Polygon
() Max Invoice Estimate
Athlete Country

13.

Refresh

Chart Data

Select Data


GIS Field: ● Athlete Geo Polygon ▼

Metric: ● Min Invoice Estimate ▼

Label

- ☒ Athlete Country
- ☐ Athlete Geo Polygon
- ☐ Min Invoice Estimate
- ☐ Max Invoice Estimate
- ☐ Avg Invoice Estimate

● Mandatory Field

 Refresh

14.
















Chart Size & Position

Width:

Height:

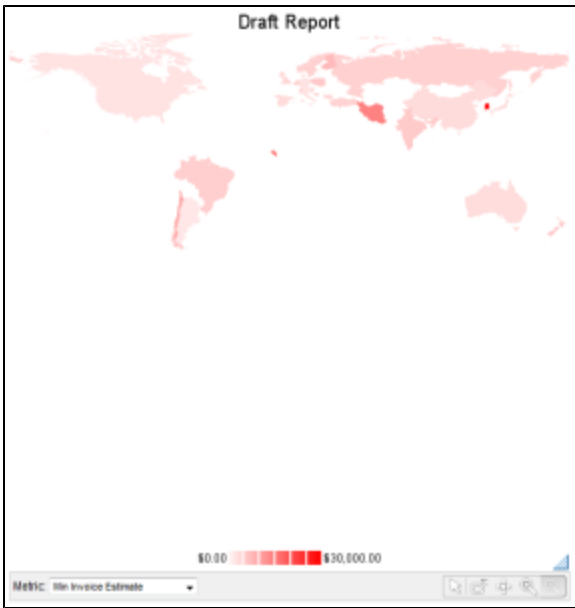
Chart Interaction

Visible Series Selection: ☒ Yes ☐ No

Bottom Navigation: ☒ On ☐ Off

Hover Navigation: ☐ On ☒ Off

15.



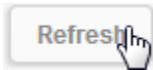
16.

17.

18. YellowfinGIS World Background



19.



20.

21.

