

GIS

- - GISGIS
 - GIS
- GIS

YellowfinGISGISGIS

GISGIS

GISYellowfinVARCHARGISGISVARCHAR

VARCHAR

1. Geo PolygonCLOB

2.

Definition Data Conversion Format Access Hierarchy Image Save

Name / Table: GEOPOLYGON / AgencyCountryGeometry

Business Name: GeoPolygon

Description: GeoPolygon

Category: Address Location Edit Categories

Data Type: Clob

Field Type: Dimension

Source: Oracle

3. WKT

Definition Data Conversion Format Access Hierarchy Image Save

Database Type: Clob

Converters: None Found

Add a Converter:

Converter: Select... Select... WKT to Geometry Converter Text To Geometry Converter WKT Geometry Converter

4. /

5.



Definition Data Conversion Format Access Hierarchy Image Save

Database Type: Clob

Converters: None Found

Add a Converter:

Converter: WKT Geometry Converter

Converts text values in WKT format into Geometry values.

Text Format: Longitude/Latitude

Cache Field: Name

Add Cancel

6. WKT

Definition Data Conversion Format Access Hierarchy Image Save

Database Type: Clob

Converters: WKT Geometry Converter

Converted Data Type: GIS Geometry

Add a Converter:

Converter: Select...

7. GIS

8.

Save

Save

Definition Data Connection Format Access Security Design

Name / Table: GEOPOLYGON / AgencyCountryGeometry

Business Name: GeoPolygon

Description: GeoPolygon

Category: Address Location [Edit Categories](#)

Data Type: Circle

Converted Data Type: GIS Geometry

Field Type:

- ☒ Dimension
- ☐ Metric

GIS

MySQLOraclePostgreSQLMS SQL Server 2008GIS

1. GIS

GIS

Definition Format Access Security Design

Name / Table: value / Geometry

Business Name: value

Description: value

Category: Report [Edit Categories](#)

Data Type: GIS Multi Polygon

Field Type:

- ☒ Dimension
- ☐ Metric

Units:

- ☒ None
- ☐ Feet
- ☐ Meters

2. //

3.

Save

Definition Format Access Security Design

Field Type: Dimension

Converted Data Type: GIS Multi Polygon

Format:

- ☒ Longitude, latitude
- ☐ Longitude, elevation
- ☐ Latitude, longitude

Circle Field:

- ☒ Default Geometry
- ☐ None

GIS

1.

Dashboard Create Browse Administration Logout

+ Create

Report

Dashboard Tab

Storyboard

View

2.

Create report using:

Drag and Drop Builder

Drag and Drop Builder

CSV Import

Freehand SQL

Advanced Options

Jasper Reports

3. Ski Team



4.

Create report using: Drag and Drop Builder

Available Views:

Search your views

Filter by:

Filter Data Source

Filter View Category

Filter View Type

Name	# Reports	Recent Size	Source	Default
Ski Team	This is a virtual view for training and other purposes			
Ski Team Cached				
New View				
EventChartSample	94	Samples		
Freehand View	126	Ski Team		
Translations - 28 My	284	Sample Data		

5. Athlete CountryAthlete Geo Polygon

6. Invoice Estimate3

7.



8.

Data Fields

Columns

Report Options

Agency

Athlete

Athlete Location

Athlete Region

Athlete Country

Athlete Latitude

Athlete Longitude

Athlete Geo Point

Athlete Geo Polygon

Athlete Payment

Invoice Amount

Cancellation Fee

Invoice Estimate

Country Code

Exchange Rate

Invoice (Half Currency)

Cost of Camp

Profit Margin

Days Between Invoice and C

Booking

Athlete Country

Athlete Geo Polygon

Invoice Estimate

Invoice Estimate

Report Options

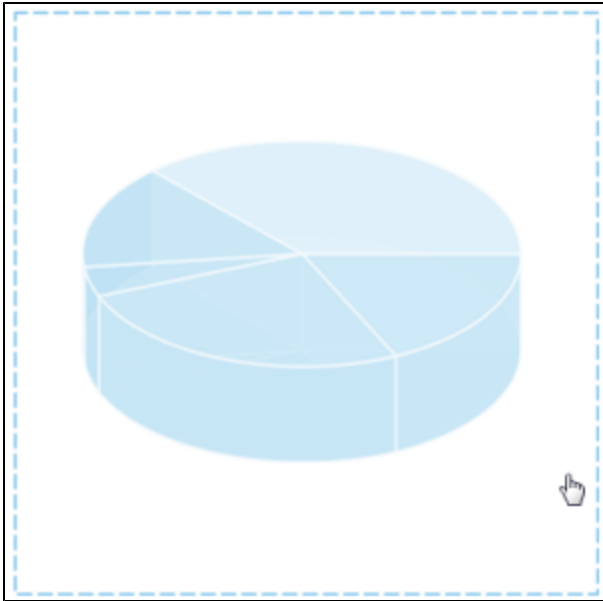
Display Data As

Data Output

Analysis

Report Type

9. GIS



10. GIS



11. GIS

12.

GISAthlete Geo Polygon
Max Invoice Estimate
Athlete Country

13.

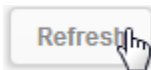


Chart Data

Select Data

GIS Field:

Athlete Geo Polygon

Metric:

Min Invoice Estimate

Label

☒ Athlete Country

☐ Athlete Geo Polygon

☐ Min Invoice Estimate

☐ Max Invoice Estimate

☐ Avg Invoice Estimate

Mandatory Field

Refresh

14.

Settings

Title

Position

Font

Style

Plot

Chart Area

Chart Size & Position

Width:

600

Height:

600

Chart Interaction

Visible Series Selection:

☒ Yes

☐ No

Bottom Navigation:

☒ On

☐ Off

Hover Navigation:

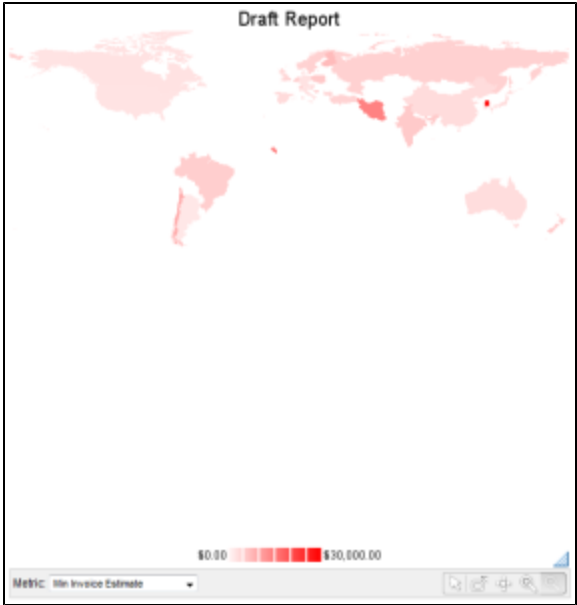
☐ On

☒ Off

Save

Cancel

15.



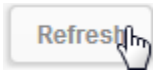
16.

17.

18. YellowfinGIS World Background



19.



20.

21.

